MAPPING HISTORICAL TRAUMA IN TULSA 1921-2021


June 2021 Season

By Victoria Harris

THE TEAM



LIBATION CEREMONY AT STANDPIPE HILL







INTRODUCTION TO GEAR









VISITING THE PATHWAY TO HOPE





LEARNING HOW TO MAP USING ADVANCED GPS







GEOGRAPHICAL SURVEY: A SYSTEMATIC EXAMINATION OF AN AREA TO DETERMINE THE CHARACTER, RELATIONS, DISTRIBUTION, AND ORIGIN OR MODE OF FORMATION OF ITS ROCK MASSES AND MINERAL RESOURCES (OR, IN OUR CASE, FINDING STRUCTURES VIA TRANSECT LINES)





WALKING THE FIRST TRANSECT LINE

FINDING OUR FIRST ARTIFACTS



A VISIT FROM THE ARBORISTS







ALL HANDS ON DECK


















STANDPIPE HILL: A PRIME ARCHEOLOGICAL SITE AND AN EXCELLENT PHOTO SPOT!











RECALIBRATING A

DRONE OR

CALISTHENICS

WORKOUT?



HASKELL STREET NEIGHBORHOOD



SOMETIMES CALLED THE
"STAIRS TO NOWHERE", THIS
NEIGHBORHOOD HOLDS
WHAT REMAINS OF
DWELLINGS AFTER THE TWIN
DESTRUCTIONS OF THE RACE
MASSACRE AND URBAN
DEVELOPMENT









A VISIT FROM THE TULSA RACE MASSACRE CENTENNIAL COMMISSION







AN OFFERING LEFT ON THE STEPS OF HASKELL STREET



POSE!



LAB DAYS





















THANKS FOR WATCHING!

